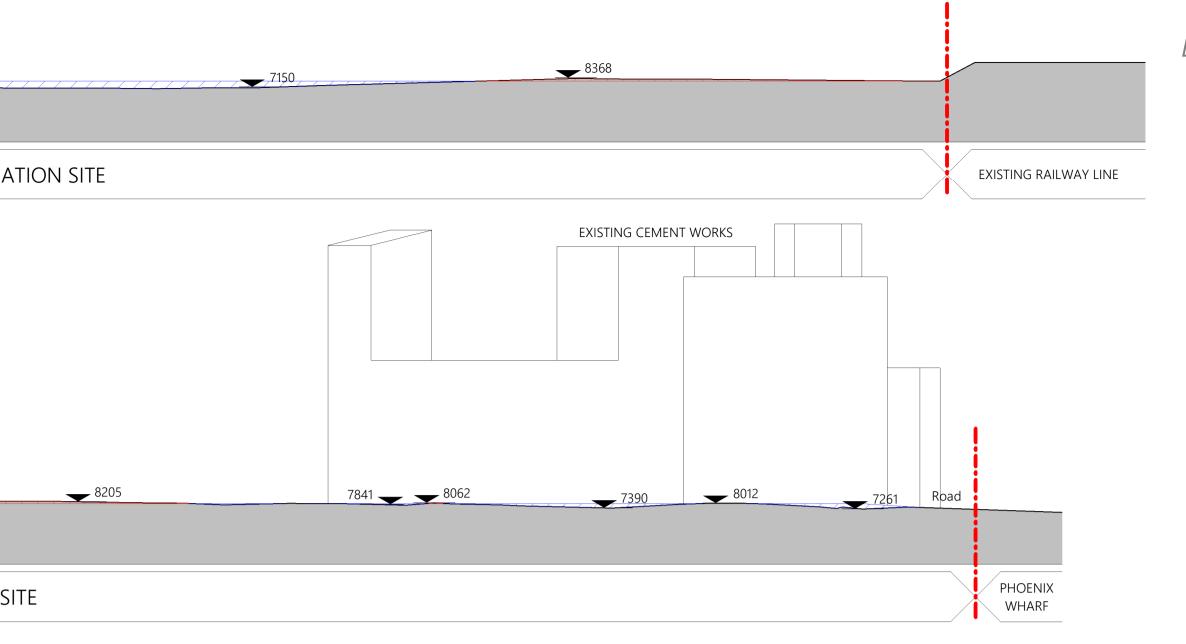
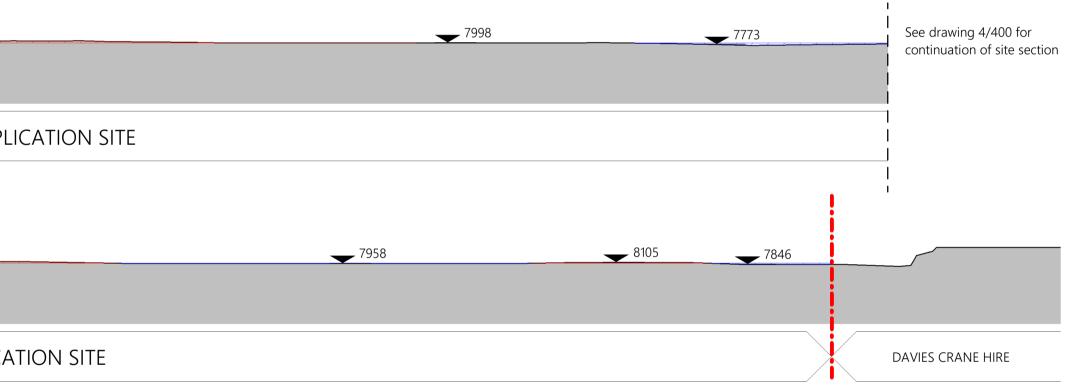
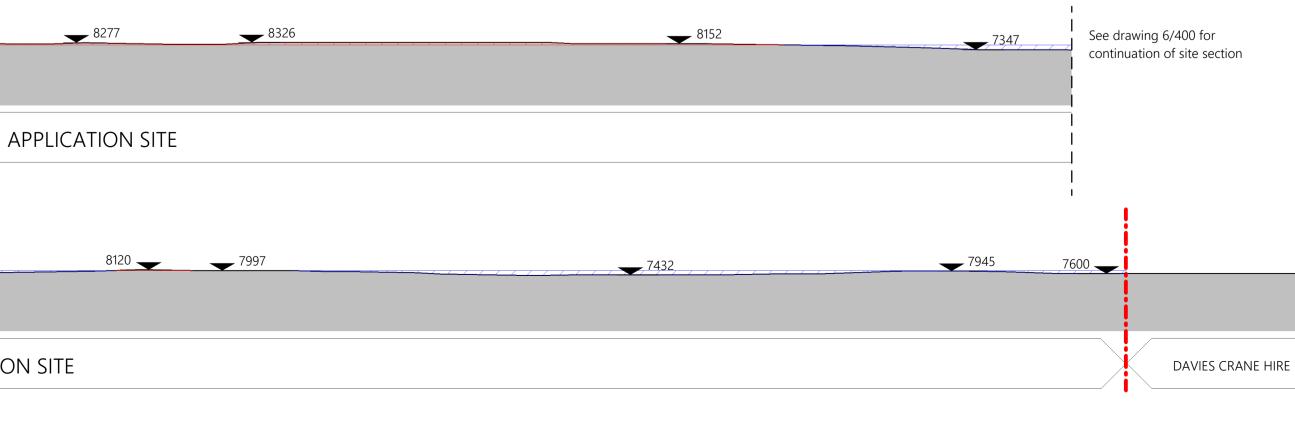
	7 <u>1</u> 46
0 Level Survey Datum	
PHOENIX WHARF	APPLICA
1 Existing Site Section 1 1:500	
8059	
← 00Level Survey Datum	
EXISTING RAILWAY LINE	APPLICATION S
2 Existing Site Section 2	
9137 8266 8815	
0 D Level Survey Datum	
ADJACENT PLOT	APPL
3 Existing Site Section 3 - Part 1 of 2	
<u>→ 8805</u> → 8203	
Quevel Survey Datum	
	APPLICA
4 Existing Site Section 3 - Part 2 of 2	
EXISTING CEMENT WORKS	
8250 7744	8321
0 Level Survey Datum	
ADJACENT PLOT	ŀ
5 Existing Site Section 4 - Part 1 of 2	
I 1 8152	
	7157, 71.57
0 Level Survey Datum	
Existing Site Section 4 - Part 2 of 2	APPLICATIC
6 <u>1:500</u>	







LanzaTech Confidential, Proprietary and Commercially Sensitive

(c) 2023 Sophem Limited info@inspirearchitects.co.uk www.inspirearchitects.co.uk

Sophem Limited t/a Inspire Architects Heywood House, Heywood. BA13 4NA 01749 605006

20m

GENERAL NOTES

10m

 All works proposed shall be conducted in accordance with the related H&S and CDM regulations. Where doubt arises over any aspect of safety, consult Inspire Architects.

30m

40m

50m

- Should any discrepency be found on this drawing or related project information then the matter should be
- brought to the attention of Inspire Architects for resolution as soon as possible.This drawing may be based on a measured survey or
- Ordinance Survey information. Do not scale from this drawing unless for planning purposes.
- All dimensions are in millimetres unless otherwise stated. Do not scale from this drawing. All information and layouts detailed on this drawing are subject to site dimension checks.
- Copyright All Inspire Architects drawings are the property and copyright of Sophem Limited and are not to be used for any purpose without prior written agreement.

NOTES • Survey information taken directly from drawings issued on December 2021 by AP Land Surveys. LEGEND • Application Boundary • Existing Site Levels • Proposed area to be cut • Proposed area to be filled • CH NC • Proposed area to be filled • Proposed area to be filled • CH NC • Proposed area to be filled • CH NC • Optimized 30.05.023 • Pi CH NC • Optimized		× / / /			
 Survey information taken directly from drawings issued on December 2021 by AP Land Surveys. LEGEND Application Boundary Existing Site Levels Proposed area to be cut Proposed area to be filled P8 CH NC 09.08.2023 P7 CH NC 25.07.2023 P6 CH NC 17.07.2023 P6 CH NC 13.07.2023 P6 CH NC 13.07.2023 P6 CH NC 13.07.2023 P6 CH NC 13.07.2023 P7 CH NC 13.07.2023 P4 CH NC 13.07.2023 P5 CH NC 13.07.2023 P6 CH NC 13.07.2023 P6 CH NC 13.07.2023 P6 CH NC 13.07.2023 P4 CH NC 13.07.2024 NC 14.07 14.	4/400	APPLI 000 1	CATION SITE		
issued on December 2021 by AP Land Surveys. LEGEND Application Boundary Existing Site Levels Proposed area to be cut Proposed area to be filled P8 CH P7 CH P6 CH P5 CH P4 CH P3 CH P4 CH P3 CH P4 CH CD NC 13.07.2023 P4 CH CD NC 13.07.2023 P4 CH NC 30.06.2023 P3 CH NC 13.07.2023 P4 CH NC 19.07.2022 P2 CH NC 30.03.2023 Revision Drawn Checked Date PROJECT NAME Project Dragon - Sustainable Aviation Fuel (SAF) Production Facility					
Application Boundary Existing Site Levels Proposed area to be cut Proposed area to be filled Proposed area to be filled P8 CH P7 CH P6 CH CH NC 13.07.2023 P5 CH P4 CH CD NC 13.07.2023 P3 CH CD NC 19.07.2023 P3 CH CD NC 19.07.2023 P4 CH CD NC 19.07.2023 P4 CH CD NC 19.07.2023 P4 CH NC 30.06.2023 P3 CH NC 30.06.2023 P2 CH NC 30.03.2023 Revision Drawn Checked Date PROJECT NAME Project Dragon - Sustainable Aviation Fuel (SAF) Production Facility<		•	•	•	
Existing Site Levels Proposed area to be cut Proposed area to be filled P8 CH P7 CH P6 CH CH NC 25.07.2023 P6 CH P7 CH NC 13.07.2023 P4 CH NC 13.07.2023 30.06.2023 P3 CH NC 23.06.2023 19.07.2022 P3 CH NC 23.06.2023 19.07.2022 P2 CH NC INC 19.07.2022 Q2 CH NC 19.07.2022 30.03.2023 Revision Drawn Checked Date Date INSERSE Architects PROJECT NAME Project Dragon - Sustainable Aviation Fuel (SAF) Production Facility	LEGEND				
Proposed area to be cut Proposed area to be filled P8 CH NC 09.08.2023 P7 CH NC 25.07.2023 P6 CH NC 17.07.2023 P5 CH NC 13.07.2023 P4 CH NC 30.06.2023 P3 CH NC 30.06.2023 P3 CH NC 23.06.2023 P1 CD NC 19.07.2022 P2 CH NC 30.03.2023 Revision Drawn Checked Date INSPIRE Architects PROJECT NAME Project Dragon - Sustainable Aviation Fuel (SAF) Production Facility		Application Bou	ndary		
Proposed area to be filled P8 CH NC 09.08.2023 P7 CH NC 25.07.2023 P6 CH NC 17.07.2023 P5 CH NC 13.07.2023 P4 CH NC 30.06.2023 P3 CH NC 23.06.2023 P1 CD NC 19.07.2022 P2 CH NC 30.03.2023 Revision Drawn Checked Date INSEPIRE Architects PROJECT NAME Project Dragon - Sustainable Aviation Fuel (SAF) Production Facility	Existing Site Levels				
P8 CH NC 09.08.2023 P7 CH NC 25.07.2023 P6 CH NC 17.07.2023 P5 CH NC 13.07.2023 P4 CH NC 30.06.2023 P3 CH NC 23.06.2023 P1 CD NC 19.07.2022 P2 CH NC 30.03.2023 Revision Drawn Checked Date INSPIRE Architects PROJECT NAME Project Dragon - Sustainable Aviation Fuel (SAF) Production Facility	Proposed area to be cut				
P7CHNC25.07.2023P6CHNC17.07.2023P5CHNC13.07.2023P4CHNC30.06.2023P3CHNC23.06.2023P1CDNC19.07.2022P2CHNC30.03.2023Revision Drawn Checked DateINSPIRE ArchitectsPROJECT NAMEProject Dragon - Sustainable Aviation Fuel (SAF) Production Facility		Proposed area t	o be filled		
PROJECT NAME Project Dragon - Sustainable Aviation Fuel (SAF) Production Facility	P7 P6 P5 P4 P3 P1 P2	CH CH CH CH CH CD CH Drawn	NC NC NC NC NC NC Checked	25.07.2023 17.07.2023 13.07.2023 30.06.2023 23.06.2023 19.07.2022 30.03.2023 Date	
Project Dragon - Sustainable Aviation Fuel (SAF) Production Facility		Arc	hite	cts	
CLEAT	Project	Dragon - S			

LanzaTech UK Limited

SHEET NAME

Existing Site Sections

SHEET SIZESCALEA11:500 @ A1STATUS CODESTATUSS2PLANNINGREVISION DATEREVISION09.08.2023P8DRAWING NUMBER

2143.01-IA-ZZ-ZZ-DR-A-0400